



Page 2 of 7

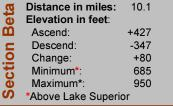
Ore to Shore: 48-Mile Hard Rock

Trail Section No. 1 Elevation Profile

Marquette, Michigan :: 1-866-370-RACE

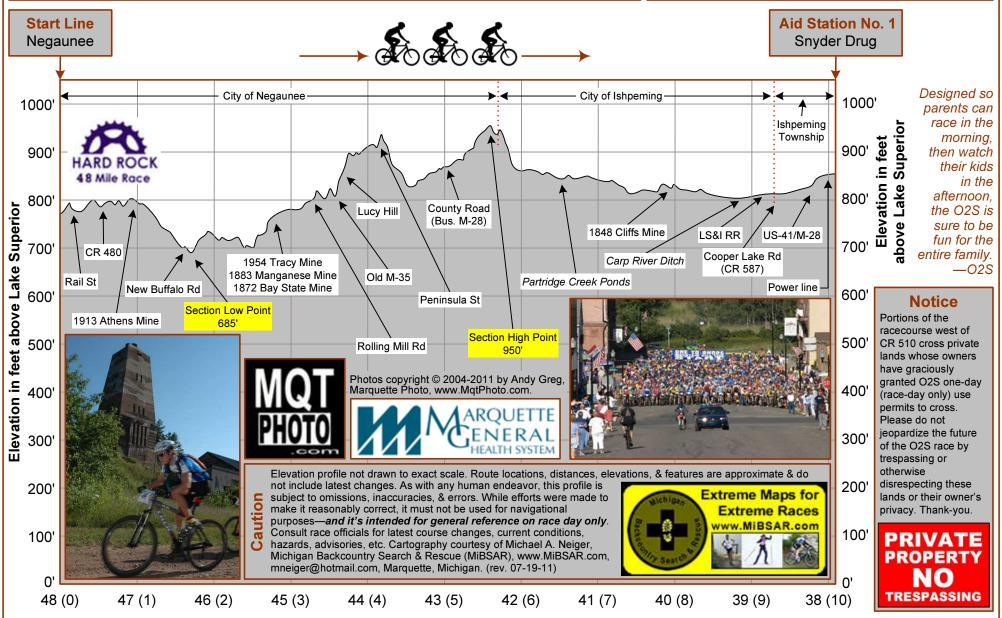
www.OreToShore.com :: OreToShore@Yahoo.com







Copyright © 2011 by Ore To Shore



Miles remaining (Miles completed)



Trail Section No. 2 Elevation Profile

Marquette, Michigan :: 1-866-370-RACE

www.OreToShore.com :: OreToShore@Yahoo.com



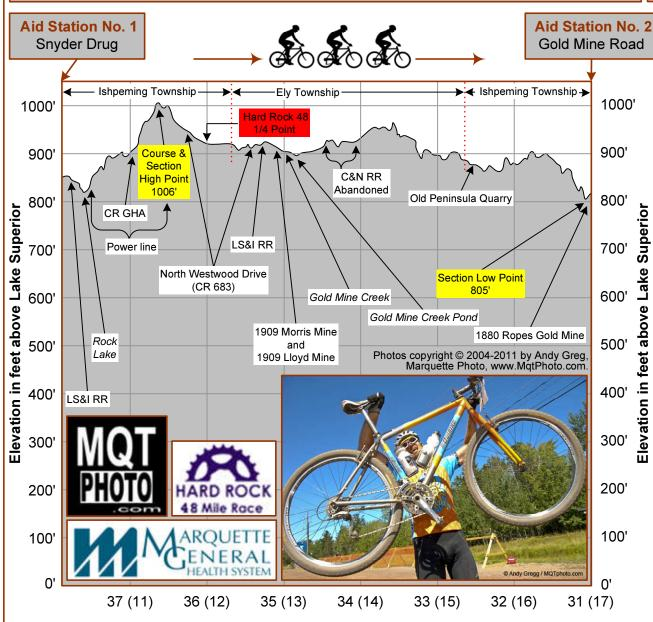
Distance in miles: 6.9 Elevation in feet: Ascend: +237 Descend: -271 Change: -34 Minimum*: 805 Maximum*: 1006

*Above Lake Superior

Map

-ocator





The O2S started off as an idea between two riding buddies. "Jeff Juntti and I wanted to create a point-to-point race that offered accessible terrain to every skill level." explained race director Scott Tuma. Putting together the O2S was no easy task....But the effort proved worthy as the O2S now attracts top Midwest riders and thousands of others. -02S



Notice

Portions of the racecourse west of CR 510 cross private lands whose owners have graciously granted O2S one-day (race-day only) use permits to cross. Please do not jeopardize the future of the O2S race by trespassing or otherwise disrespecting these lands or their owner's privacy. Thank-you.

TRESPASSING

Caution

Elevation profile not drawn to exact scale. Route locations, distances, elevations, & features are approximate & do not include latest changes. As with any human endeavor, this profile is subject to omissions, inaccuracies, & errors. While efforts were made to make it reasonably correct, it must not be used for navigational purposes—and it's intended for general reference on race day only. Consult race officials for latest course changes, current conditions, hazards, advisories, etc. Cartography courtesy of Michael A. Neiger, Michigan Backcountry Search & Rescue (MiBSAR), www.MiBSAR.com, mneiger@hotmail.com, Marquette, Michigan. (rev. 07-03-11)



Copyright © 2011 by Ore To Shore

Page 3 of 7 Miles remaining (Miles completed)



Trail Section No. 3 Elevation Profile

Marquette, Michigan :: 1-866-370-RACE

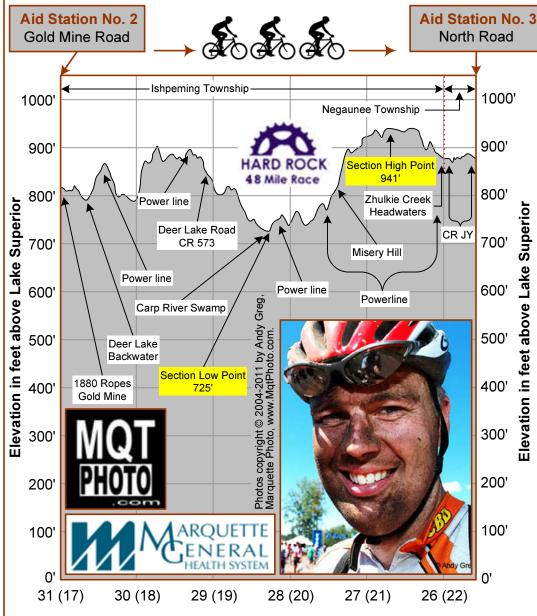
www.OreToShore.com :: OreToShore@Yahoo.com











Scott Tuma, 2011 O2S Race Director, on the growing popularity of the O2S...

First, I think it's our geography. We have great terrain here in Marquette County. It's not flat by any means, but it's not as undoable as the Colorado Mountains either.

With Lake Superior as a backdrop. magnificent views are provided as some racers descend practically 1,000 feet. Sometimes I know it doesn't seem like it. especially at Kirby's Hill, but from 20 or so miles out, you're on a gradual decline towards the lake for the duration.

Secondly, we've designed a course that's interesting to all levels of riders. We're attracting some of the

Mid-West's top riders who enjoy the challenge of the 48-mile course, but we are also attracting riders for the 28-mile race who have never before entered anv race.

They feel comfortable enough knowing that there is support on the trail. that the trail isn't too technical and that they can ride for their own personal enjoyment.

Notice

Portions of the racecourse west of CR 510 cross private lands whose owners have graciously granted O2S one-day (race-day only) use permits to cross. Please do not ieopardize the future of the O2S race by trespassing or otherwise disrespecting these lands or their owner's privacy. Thank-you.



Caution

Elevation profile not drawn to exact scale. Route locations, distances, elevations, & features are approximate & do not include latest changes. As with any human endeavor, this profile is subject to omissions, inaccuracies, & errors, While efforts were made to make it reasonably correct, it must not be used for navigational purposes—and it's intended for general reference on race day only. Consult race officials for latest course changes, current conditions, hazards, advisories, etc. Cartography courtesy of Michael A. Neiger, Michigan Backcountry Search & Rescue (MiBSAR), www.MiBSAR.com, mneiger@hotmail.com, Marquette, Michigan. (rev. 07-19-11)



Copyright © 2011 by Ore To Shore

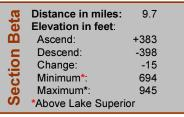
Page 4 of 7 Miles remaining (Miles completed)



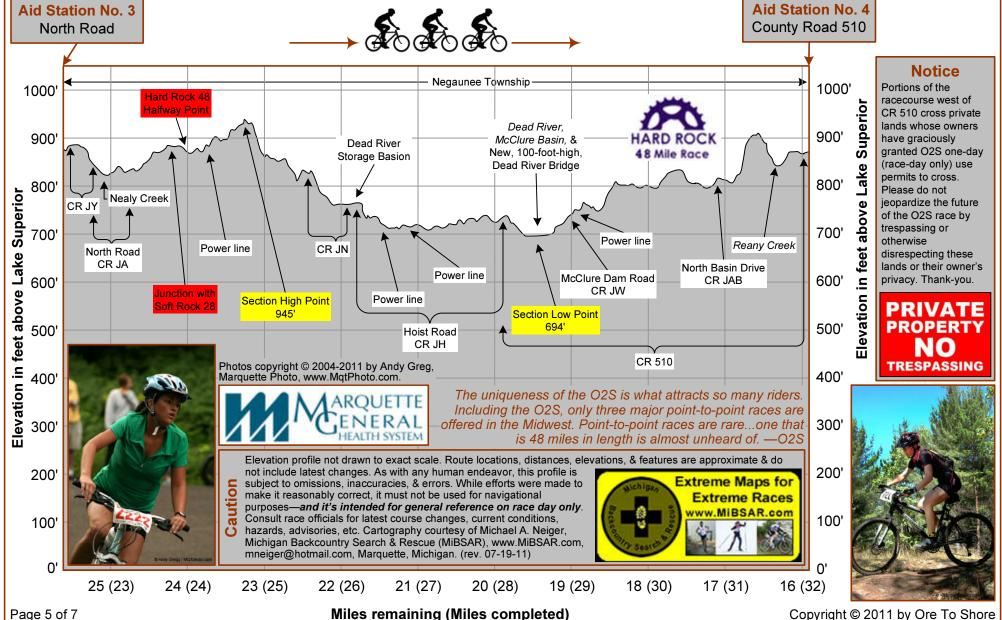
Trail Section No. 4 Elevation Profile

Marquette, Michigan :: 1-866-370-RACE www.OreToShore.com:: OreToShore@Yahoo.com











Trail Section No. 5 Elevation Profile

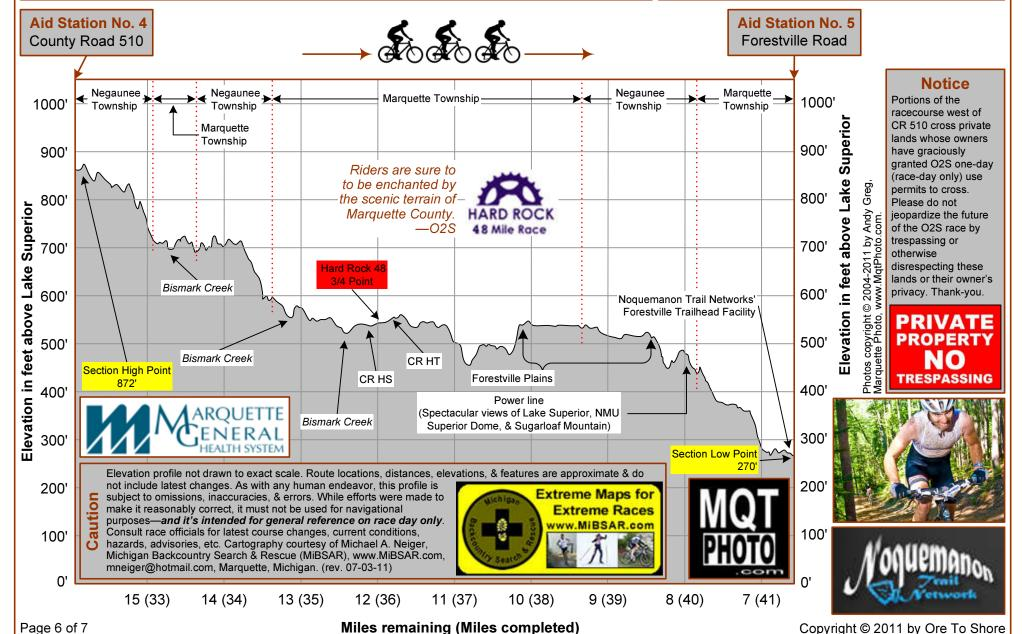
Marquette, Michigan :: 1-866-370-RACE

www.OreToShore.com :: OreToShore@Yahoo.com



Distance in miles: 9.3 Beta Elevation in feet: Ascend: +92 Descend: -685 Section Change: -593 Minimum*: 270 Maximum*: 872 *Above Lake Superior







Trail Section No. 6 Elevation Profile

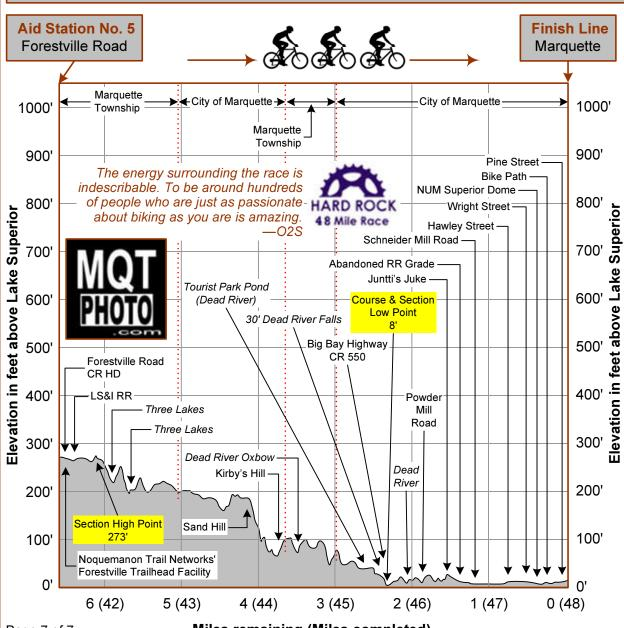
Marquette, Michigan :: 1-866-370-RACE

www.OreToShore.com :: OreToShore@Yahoo.com



Distance in miles: Section Beta Elevation in feet: Ascend: +3 -266 Descend: -263 Change: Minimum*: 273 Maximum*: *Above Lake Superior









Notice

Portions of the racecourse west of CR 510 cross private lands whose owners have graciously granted O2S one-day (race-day only) use permits to cross. Please do not ieopardize the future of the O2S race by trespassing or otherwise disrespecting these lands or their owner's privacy. Thank-you.





Caution

Elevation profile not drawn to exact scale. Route locations, distances, elevations, & features are approximate & do not include latest changes. As with any human endeavor, this profile is subject to omissions, inaccuracies, & errors. While efforts were made to make it reasonably correct, it must not be used for navigational purposes-and it's intended for general reference on race day only. Consult race officials for latest course changes, current conditions, hazards, advisories, etc. Cartography courtesy of Michael A. Neiger, Michigan Backcountry Search & Rescue (MiBSAR), www.MiBSAR.com, mneiger@hotmail.com, Marquette, Michigan. (rev. 07-19-11)

